









Long-Term Agroecosystem Research Network

A new network developing national strategies for the sustainable intensification of agricultural production

Notes from the **Agricultural Research Service Office of National Programs**



Teferi Tsegaye, PhD LTAR Network National Program Leader

The Sustainable Intensification of **U.S. Agriculture**

Agriculture in the United States must respond to escalating demands for productivity and efficiency, as well as pressures to improve its stewardship of natural resources. Growing global population and changing diets, combined with a greater societal awareness of agriculture's role in delivering ecosystem services beyond food, feed, fiber, and energy production, require a comprehensive perspective on where and how U.S. agriculture can be intensified sustainably.

Agricultural intensification involves increasing production while optimizing the use of system resources. However, intensification also needs to be sustainable. This can be be done by balancing increased production with the need to conserve natural resources and to protect the environment while promoting rural prosperity.

Sustainable intensification will increase our food security Preserve cultural value, reduce reliability on external while shrinking the environmental footprint of agriculture. inputs, improve economic stability and resilience, and These strategies strive to maximize yields while simulconvey the social and environmental values of rangelands, taneously reducing detrimental environmental impacts. grazinglands, and croplands. However, they must also be tailored to distinct climatic, ecological, political, and socioeconomic contexts.

All of us want safe and nutritious food, clean water to drink, and clean air to breathe. We also yearn for health and well-being, comfort, prosperity, and the ability to pass these amenities to our children and descendants. Agriculture not only provides our food, but it is the link that connects us to our legacy, because all life is inextricably linked in the great web of ecosystem services that is Planet Earth.

Thus, the LTAR network was created to make certain this link is never broken by developing the science to ensure that agriculture is sustainable and capable of providing for our needs long into the future.

The LTAR network also recognizes that a limit exists to how many living organisms Planet Earth can support under current conditions and management strategies. The overarching purpose of the LTAR network is to ensure that science addresses not only enhancing production, but also protecting the environment, sustaining ecosystem services, and promoting rural prosperity.

Teferi Tsegaye teferi.tsegaye@ars.usda.gov



Rural Prosperity

Productivity

Sustainability

Environment

- Productivity

Increase production per unit of input such as labor, time, land, water, fertilizer, agrochemicals, seed, or feed.

Rural Prosperity

Environment

Assess the synergies and tradeoffs among ecosystem services, such as greenhouse gas emissions, soil health, biodiversity, and water quality and quantity, to provide producers and agencies with important information and new techniques for management and economic decision making.

LTAR Network Site	Year Established*	Major Agricultural Commodities
Archbold-University of Florida	1941	Beef cattle, citrus, forages, sugarcane
Central Mississippi River Basin	1971	Beef cattle, swine, corn, soybeans, wheat, forages
Central Plains Experimental Range	1937	Beef cattle, corn, wheat, forages
R. J. Cook Agronomy Farm	1999	Dairy cattle, small grains (wheat, barley), pulses, forages, oilseeds
Eastern Corn Belt	1974	Dairy cattle, poultry, swine, corn, soybeans, wheat, forages
Great Basin	1961	Beef cattle, dairy cattle, barley, forages
Gulf Atlantic Coastal Plain	1965	Beef cattle, poultry, corn, peanuts, cotton, vegetables, forages, biofuel feedstocks
Jornada Experimental Range	1912	Beef cattle, forages, cotton
Kellogg Biological Station	1951	Corn, soybean, wheat, forages, cellulosic biofuels
Lower Chesapeake Bay	1910	Dairy cattle, poultry, corn, soybeans, small grains (wheat, barley, rye), forages, vegetables
Lower Mississippi River Basin	1981	Catfish, poultry, corn, soybeans, wheat, rice, sugar cane, cotton
Northern Plains	1912	Beef cattle, sheep, small grains (wheat, barley, oats), corn, soybeans, pulses, forages, oilseeds
Platte River/ High Plains Aquifer	1912	Beef cattle, swine, corn, soybeans, wheat, forages
Southern Plains	1948	Beef cattle, small grains (wheat), forages, cotton
Texas Gulf	1937	Beef cattle, poultry, corn, cotton, small grains (wheat, oats), forages
Upper Chesapeake Bay	1968	Beef cattle, dairy cattle, poultry, corn, soybeans, small grains (wheat, barley, oats, rye), forages
Upper Mississippi River Basin	1992	Beef cattle, dairy cattle, swine, poultry, corn, soybeans, oats, forages
Walnut Gulch Experimental Watershed	1953	Beef cattle, forages

*All the sites were conducting research and collecting data before the LTAR network formed in 2012.

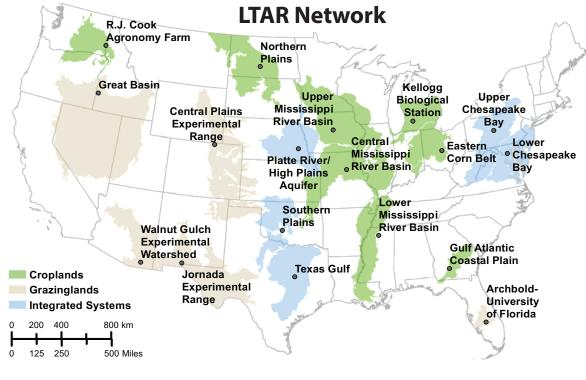
The Long-Term Agroecosystem **Research Network**

In pursuit of sustainable U.S. agriculture, the U.S. Department of Agriculture (USDA) launched the Long-Term Agroecosystem (LTAR) network. The LTAR network is composed of 18 locations distributed across the contiguous United States working together to address national and local agricultural priorities and advance the sustainable intensification of U.S. agriculture.

The LTAR network represents a range of major U.S. agroecosystems, including annual row cropping systems, grazinglands, and integrated systems representative of roughly 49 percent of cereal production, 30 percent of forage production, and 32 percent of livestock production in the United States. Furthermore, the LTAR sites span geographic and climatic gradients representing a variety of challenges and opportunities to U.S. agriculture.

The LTAR network uses experimentation and coordinated observations to develop a national roadmap for the sustainable intensification of agricultural production. While the LTAR network is a new network, experimentation and measurements began at some LTAR sites more than 100 years ago, while other locations started their research as recently as 19 years ago.

A primary goal of LTAR is to develop and to share science-based findings with producers and stakeholders. Tools, technologies, and management practices resulting from LTAR network science will be applied to the sustainable intensification of U.S. agriculture. Technical innovations, including new production techniques, genetics, and sensor infrastructure applied at the farm/ranch level can increase the capacity for adaptive management, reduce time and operational costs, and increase profits and the quality of life for producers.





LTAR Coordinated Research

The LTAR network integrates question-driven research projects with common measurements on multiple agroecosystems (croplands, rangelands, and pasturelands) and develops new technologies to address agricultural challenges and opportunities. In addition, the LTAR network provides common measurements and data streams that complement other federally-funded national networks, such as the National Ecological Observatory Network (NEON) and the Long Term Ecological Research (LTER) network. The LTAR network features four linked approaches.

1. Coordinated Agroecosystem Research

Coordinating our research enables us to improve our understanding of how agroecosystems function at the field, regional, and national scales. Every network site has experiments with common goals and methods aiming to increase agricultural productivity and profitability while reducing negative environmental impacts, enhancing ecosystem services from agricultural landscapes, and improving opportunities for rural communities. Coordinated research allows scientists to develop and to test innovations across the United States, including new genetics, new production techniques, and sensor infrastructure.

2. Information Management

The LTAR network is committed to making its data open to researchers and the public. LTAR data managers and

Data

Evolving

LTAR

Products

Communicatic

Outreach

Working

Groups

Commor

Experiments

New

Managem

scientists are developing new approaches to organize and to integrate data across the LTAR network and partner sites. New data portals and visualization tools will accelerate scientific discoveries and bring real-time management technologies to producers' hand-held electronic devices.

3. New Management **Technologies and Tools**

Producers, landowners, policymakers, and the public want Common to make informed decisions agricultural systems about based on productivity, ecosystem services, off-site impacts, market conditions, rural prosperity, and future climate. Linking field monitoring, remote sensing, computer models, and web and mobile

technologies provides scientists and producers with the tools to evaluate the multiple effects of agronomic practices



and to manage the tradeoffs between production and nonproduction services. Site-specific decision support tools can

Precision

nvironmenta

Tools

Agricultural Innovation

Partnership

also enhance adaptive management, improve conservation investments, and reduce producer overhead costs.

4. Agricultural Innovation **Partnerships**

Effective engagement with producers, industry, and other stakeholders increases the utility and adoption of information and technologies. The LTAR network includes social scientists in collaborative experiments to understand stakeholder needs and to incorporate new science information in practices and technologies that are adopted by producers and accepted by the public. Collaborations with industry promote the refinement and

dissemination of technologies and expand mar-

kets for sustainably-produced agricultural products.

Group Type	Function
Measurement	Develop and implement methods to collect commo measurements across the network
Information Management	Provide the computing and data management infrastructure necessary fo network-wide research
Coordinated Research	Conduct question-driven research ranging from regional to network-wide scales
Agricultural Management Technologies	Develop new tools to improve agricultural productivity and environmental outcomes
Outreach and Communication	Develop strategies to disseminate network developments and engage with producers, policy makers, and stakeholders

Taking on the **Big Challenges**

Modern agriculture strives to provide food while maintaining other ecosystem services like clean air and water, biodiversity, and climate regulation. However, the increasing global population, greater demand for environmental stewardship, and changing climatic conditions require a concerted effort by all agricultural scientists to develop improved agricultural systems and strategies.

The newly-formed LTAR network is uniquely poised to address the local to global challenges facing agriculture. For example, the LTAR network examines the influence of agricultural practices on the water cycle so that water resources can be used in the most effective and efficient manner. At the same time, the network develops new strategies for preserving and increasing soil health and for using nutrient resources wisely. Combining this knowledge allows LTAR scientists to develop innovative cropping systems and to improve grazinglands management while actively maintaining agroecosystem health.

LTAR Working Groups

Not all of the science needed for LTAR's success exists. The LTAR network uses network-level working groups to achieve research goals. Working groups are research incubators that coalesce around specific topics and agricultural challenges and opportunities. The groups develop or improve research methods, models, and tools. These groups also carry out coordinated, large-scale data collection and provide the infrastructure required to analyze and to disseminate these data.

Network-wide projects allow scientists from many disciplines to develop novel scientific insights at regional to national scales, evaluate whether and where these insights are applicable, and then adapt tools to local conditions. Working groups engage with stakeholders, producers, and industry in developing and disseminating these products.



Conserving Water Resources

The circulation of water between the atmosphere, the soil, and the Earth's water bodies is described by the water cycle. These water pathways, which include precipitation, stream and river drainage, and evaporation, are often complex and affect the productivity and sustainability of agriculture. However, human activities including agriculture can also influence those pathways. In addition, some processes, such as evaporation and crop water use, are affected by temperature.


Understanding these processes is critical to ensure the sustainability of intensified agriculture in the future. LTAR network scientists will use data and information about these processes to help producers best utilize the precipitation they have now and will have in the future, while limiting soil loss and the transport of agricultural chemicals into streams, aquifers, and the atmosphere.

Measuring Water Resources

Measuring the components of the water cycle across the LTAR network provides insight about how water is used in a diverse range of agroecosystems. LTAR network scientists have installed instruments and advanced sensors throughout the network to measure precipitation and other meteorological conditions, surface runoff and water quality at multiple scales, and atmosphere-biosphere interactions using eddy flux towers. Data from eddy flux towers are used to calculate the amount of water and carbon that moves in and out of the atmosphere.

LTAR network scientists have also developed water budgets for all the sites, providing a baseline to understand how water pathways can shift as a result of management practices or varying climate. These also serve as templates for nutrient budgets (carbon, nitrogen, and phosphorus) at each site.

These data are used to develop more accurate methods and models to predict crop yields, to monitor crop stress due to increased temperature or excess soil wetness, and to inform irrigation decisions.



Maintaining Clean and Healthy Water

LTAR network scientists are evaluating water quality benefits associated with conservation practices using LTAR network data and data gathered by others. These projects include demonstrating the effectiveness of conservation systems that reduce soil erosion and contaminant transport and developing robust measurement strategies to improve predictions of contaminant movement.

For example, the time that groundwater remains underground before it enters surface waters affects how quickly land use and land management changes will influence components that affect stream water quality. LTAR network scientists have discovered a new way to measure this lag time and are conducting a network-wide experiment to understand how this lag time varies with watershed size and environmental parameters. In another network-wide project, LTAR network scientists are using advanced optical measurements to characterize dissolved organic matter (chemicals formed from decaying aquatic and terrestrial organisms and from anthropogenic sources) in surface waters. These network-wide experiments will help watershed managers develop conservation plans that minimize contaminant transport in the landscape.

Developing New Tools

LTAR scientists develop and use models to predict runoff, erosion, and contaminant inputs to waterways due to rain or snowmelt. These models, used by land managers and incorporated into apps for farmers and producers, include the Soil and Water Assessment Tool (SWAT), the Annualized Agricultural Non-Point Source Pollution Model (AnnAGNPS), the Kinematic Runoff and Erosion Model (KINEROS), the Automated Geospatial Watershed Assessment (AGWA, which provides a GIS interface to the KINEROS and SWAT), the Grassland Productivity Estimates tool (Grass-Cast), and the Snowmelt Runoff Model (SRM).

LTAR network scientists are also developing weather and climate tools to assist the LTAR community with their needs for historical and future weather data, seasonal forecasting, climate inputs to models, and documentation of historical and future trends in temperature, precipitation, and extreme events.

Remote sensing technologies ranging from Unmanned Aerial Vehicles (UAVs) to satellite-based sensors also provide model inputs and model validation data. Using these data streams, LTAR network scientists are developing fine-scale vegetation maps, daily maps of crop growth, and maps of evaporation and crop water use at sub-field scales. These improved maps are used to manage precision grazing in rangelands, to estimate crop yields, to understand how crop water use responds to management, to assess the impacts of irrigation strategies or a changing climate, and to provide early signals of crop stress caused by excessively dry or wet conditions.



ltar | 9



Preserving Soil Health and Minimizing Soil Losses

Soils are critical elements of agroecosystems because they supply nutrients and water to crops and rangelands, and they recycle nutrients from animal manures and other nutrient-rich wastes. Well-managed, healthy soils ensure robust crop and forage production which contributes to the economic stability of rural communities. Soils also provide ecosystem services, such as regulating the water supply, cycling nutrients, maintaining biodiversity, and mediating greenhouse gases. However, soil losses due to water and wind erosion remove key components of the soil and reduce crop fertility. Keeping soil in the fields and on grazinglands also prevents the loss of nutrients and pesticides associated with the soil particles in field runoff from entering nearby surface water.

Monitoring Soil Health

Soil health and its resiliency refer to maintaining or improving the functions that soils serve in agroecosystems and the capacity of the soil to recover from disturbances like weather extremes and climatic changes. LTAR network scientists are examining soil microbial communities and their roles in successful crop production and are developing methods to predict soil health and its resiliency. Furthermore, integrating soil physical, biological, and chemical information with plant, atmosphere, and hydrologic data will provide a more complete picture of agroecosystem function and properties. Farmers, ranchers, and soil conservationists need this information about soil conditions to make the best agronomic decisions.

Carbon Cycle

Calculating the amount of carbon sequestered and released from agricultural lands is essential to developing a complete carbon budget. However, carbon budgets also require more robust technologies to analyze large areas. LTAR network scientists are carrying out studies using eddy flux tower measurements 1) to compare conventional corn-soybean rotation to a corn-soybean rotation with reduced tillage and a rye cover crop and 2) to conduct comparisons of grazing and land management strategies on carbon budgets in grazinglands. Results showed that soil carbon losses were greater under the conventional management systems. This comparative approach will be applied to conventional and aspirational agroecosystems at all LTAR sites.

Developing New Tools

LTAR network scientists have developed new models and tools to predict conditions that lead to erosion, so producers can reduce soil losses. The Rangeland Hydrology and Erosion Model (RHEM) is the first tool to predict hillslope erosion in rangelands based on changes in vegetation canopy and ground cover, and the Aeolian EROsion model (AERO) is a decision support tool for wind erosion assessment.

Producers employ a suite of conservation practices they can use to reduce erosion and to mitigate chemical transport. USDA in collaboration with conservation groups used watershed data to validate the online conservation toolbox Agricultural Conservation Planning Framework (ACPF), which has been designed for these stakeholders. The ACPF toolbox uses information about crop rotations, soils, and topography to identify sites where conservation practices, such as buffer strips, terraces, and wetlands, are best suited.

Using Nutrient Resources Effectively

Reducing nutrient losses from crop and livestock production is an important component of improving soil, water, and air quality across the United States and can play a role in improving economic performance of farms and ranches. However, the development of an effective nutrient management program for specific locations depends on many factors including soil type, topography, climate, and the types of cropping and livestock systems used. LTAR scientists carry out research on nutrient cycling and transport into and out of ecosystems. The results will help producers keep nutrients where they are needed and help land managers target areas where conservation practices will be most effective in mitigating nutrient losses.

Management Practices

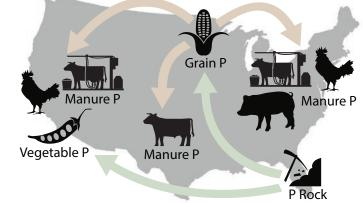
LTAR network scientists are developing and testing regionally-specific practices that allow producers to manage nutrients efficiently while maintaining production yields. Vegetable P Manure P For example, scientists have identified areas in the landscape (environmentally-sensitive areas poorly suited for crop production) where planting biofuel crops reduces nitrogen The case for Phosphorus (P) is shown here. LTAR network scientists losses to surface waters while providing substantial feedstock are evaluating strategies to recouple agricultural systems through biomass for biofuel production. Others showed that manure the sustainable reuse of manure nutrients using manuresheds injection reduces ammonia volatilization, conserving (similar in concept to watersheds), which are the manure-spreadcrop-available nitrogen and reducing the need for supplemenable croplands in the geographic, environmental, and social radius tal fertilizers. LTAR network researchers are also addressing of one or more animal feeding operations. Working as a network the integration of livestock and crops through the grazing of allows LTAR scientists to identify viable solutions for closing crop residues and cover crops. The resulting livestock manure fragmented nutrient cycles to improve productivity, environmental serves as fertilizer, replacing synthetic fertilizer use. quality, and rural prosperity in locally appropriate ways.

Models and Tools

Producers are using computer software tools to guide site-specific decisions about timing and amounts of fertilizers and manure that can safely be applied and to target the most effective placement of conservation structures in the landscape. For example, the Annual Phosphorus Loss Estimator Tool, developed by USDA, is part of Wisconsin's nutrient management planning software called SnapPlus (Soil Nutrient Application Planner). The program helps farmers make the best use of their on-farm nutrients, as well as make informed and cost-effective commercial fertilizer purchases. In other work, LTAR network scientists used reflectance sensors and custom software to control variable-rate fertilizer applicators for improved nitrogen management. This approach has been shown to reduce the amount of nitrogen used and increase yields when compared to typical uniform application of fertilizer.

Manuresheds – Recoupling Crop and Livestock Agriculture

Over the last 100 years, U.S. farms have become increasingly specialized. Crops and livestock were previously grown together on the same farm, but now they typically exist as separate operations with much of the U.S. livestock raised or finished in confined areas. Animal feeding operations import feed from crop farms that can be geographically distant from the animals. Few mechanisms exist to return the unconsumed nutrients in the manure to areas to grow more feed. This decoupling of crop and livestock agriculture has contributed to the fragmentation of nutrient cycles and can result in the decreased water quality and quality of life for rural Americans living near feeding operations.







Improving Cover Crop Performance

Cover crops provide numerous agroecosystem services. They can conserve and build soils, increase water and nutrient availability and use efficiency, and improve crop productivity and resilience. However, the effects of cover crops on these agroecosystem services are a function of the quality and quantity of their performance. Consequently, development of management practices and decision tools are needed.

Cover Crop Management

Cover crop performance depends on their genetics, climate, soil, and how they are managed (planting and termination method and timing). LTAR network scientists are quantifying these factors and defining optimal, region-specific strategies to maximize cover crop performance. This work includes breeding new cover crop germplasm, quantifying climate- and soil-specific performance, testing novel cover crop establishment equipment, and developing high-residue, no-till cash crop planting technology.

Cover Crop Flowers for the Bees

Flowering cover crops, such as sunflowers, can be beneficial to pollinators as well as the soil, and the flower size is important in attracting pollinators, but measuring the blossom size by hand can be imprecise and time-consuming. LTAR network scientists developed an image processing method to obtain more precise and objective measurements while reducing time and labor in the field. Producers can also use this method to estimate seed yields.

Cover Crop Tools for Farmers and Decision Makers

The effectiveness of a cover crop strategy is site-specific. LTAR network scientists are developing decision support tools to help farmers achieve their goals with cover crops.



The Cover Crop Chart (Version 3, 2018) helps U.S. farmers select the most advantageous cover crops for their land with information on 66 cover crops and their benefits. LTAR network scientists have also developed the datasets used to construct the cover crop module in the Adapt-N decision tool, which is used by producers to make agronomic decisions on 1.5 million acres in 38 states. Lastly, scientists are creating a decision support platform that integrates a suite of decision support tools (species selection, seeding rates, economics, water, and nitrogen) that are national in scope but site-specific in recommendation.

Winter cover crops protect lands harvested in the fall and can sequester the nutrients not utilized by the previous crop, preventing the transport of those nutrients to surface waters. However, until now, evaluating how agronomic practices and climatic factors affect winter cover crop performance typically required individual field inspections. LTAR network scientists working with the Maryland Cover Crop Program (MCCP) used remotely-sensed data to develop a tool to evaluate cover crop performance across the state. This information was then used to ensure that conservation funds were spent based on performance. This tool is now being used operationally by MCCP throughout Maryland and can be adapted to other regions.



Managing Livestock and Pasturelands Sustainably

Livestock grazing is the most extensive land use in the United States, and grazinglands are greatly valued for the wealth of ecosystem services they provide. LTAR grazingland research reflects the diversity of U.S. grazinglands and the many approaches needed for effective management of a variety of systems, from the arid and semiarid lands of the Great Basin, Southwest, and Central and Southern Plains to more humid pastures in the Chesapeake Bay watershed and sub-tropical Florida. Opportunities for sustainable intensification of grazing production vary among these different regions, but an overarching objective is to inform decision-making about grazing management, including timing of grazing schedules, distribution and density of grazing animals, and the kind/class of animal.

LTAR network scientists are advancing precision technologies to understand and to predict livestock use in diverse landscapes. Ranchers and pasture graziers are integral to this research process. For instance, they are central participants in the Collaborative Adaptive Rangeland Management experiment in the Great Plains, which has been underway for nearly a decade, and in a study in the arid west comparing heritage and conventional cattle breeds at five working ranches and two feedyards.

In addition, LTAR network scientists are working to improve understanding of the interactions among socio-economic dynamics, environmental factors, and production practices in the grazinglands across the U.S. Current analyses include the evaluation of synergies and tradeoffs of adopting aspirational compared to conventional management. Overall, these network efforts are tailored to improve production, protect environmental quality, and maintain webs of social relations among livestock producers and rural communities in U.S. grazinglands, valued for the range of ecosystem services they provide in the United States and globally.

Maintaining **Agroecosystem Health**

Managing healthy agroecosystems means establishing and maintaining desired plant communities that are resilient to climate variability. This reduces sediment loss, improves water quality and quantity, and enhances stream flow that benefits wildlife habitat and biological diversity. Invasive species include non-native grasses as well as native trees and shrubs that have expanded their range. Unwanted plants can alter ecological and hydrological processes, reduce wildlife habitat, reduce productivity, affect human health, and have an enormous economic cost.

Invasive Species Management

Rangeland and cropping systems managers approach the threat of invasive species in multiple ways. The effective management of woody species is essential for the sustainability of 400 million acres of rangelands in the central and western United States. Brush management is one of the most cost-shared and implemented conservation practices on grazinglands. Its application can lead to increased forage, more protective plant cover, and less erosion. Fire is also used as a conservation practice in the management of grazinglands and can be an effective tool for restoration.

In croplands, invasive species and weeds are becoming increasingly resistant to traditional methods of control like herbicides. LTAR network scientists are working to develop different control strategies. One is example is using the Harrison Seed Destroyer (HSD), which connects to a combine and substantially reduces seed germinations by grinding the portion of the chaff that contains weed seeds.

Developing New Tools

Remote sensing-based tools and models allow scientists to examine the effects of brush management over large heterogeneous landscapes. The Rangeland Brush Estimation Toolbox (RaBET) is a geospatial tool that uses satellite imagery to assess changes in woody vegetation cover over space and time for large, mixed landscapes. RaBET provides maps of woody cover that can be used for planning and as input into models like RHEM.

LTAR scientists are using tower-mounted digital cameras called phenocams to make real-time on-the-ground measurements of the seasonal patterns in plant productivity (phenology). These observations are coupled with eddy flux tower carbon measurements to verify remotely-sensed data and to improve estimates of grazingland and cropland productivity. This work will enable land managers to evaluate agronomic changes on agroecosystem health and assess how phenological data can be inform and refine sustainable intensification strategies. In addition, LTAR scientists are exploring how plant diversity and plant traits are related to stability and resilience of productivity in relation to climate and management.

Looking Towards the Future of **U.S. Agriculture**

The charge placed on the LTAR network is to anticipate and to prepare for the future of U.S. agriculture. The LTAR network was created to develop the science that renders agriculture sustainable and satisfies the needs of a growing global population without diminishing the provision or quality of other ecosystem services, while enhancing rural prosperity and the health, well-being, and prosperity of people for generations to come.

Increasing the production of commodities in the United States requires strategies that reflect the diversity of U.S. agroecosystems. However, as policies, markets, and consumers change demands on U.S. agriculture, agricultural science must rise to the challenge. To achieve greater productivity, agriculture must therefore adopt an approach that includes a genetics, environment, and management (Genetics x Environment x Management x Social interactions) approach to understand and to overcome the constraints to productivity, which is at the core of the LTAR network mission.

For agriculture to achieve its potential to enhance the environment, LTAR is developing new strategies that can be applied at field, landscape, and regional scales, recognizing that some desired outcomes are easier to achieve than others.



Efficient implementation of these strategies must target technology, management, and infrastructure to areas offering the greatest opportunities for greater productivity, new products and markets, and enhanced ecosystem services.

To support rural prosperity in the United States, agriculture must promote vibrant rural community institutions and economic infrastructures that provide equitable access to natural resources and reduce health risks to rural citizens. To accomplish this, LTAR also seeks partnerships with private industry that facilitate adoption of technologies and strategies where sustainable intensification of multiple ecosystem services is the shared goal.

The LTAR network looks forward to collaborating with other scientific institutions and networks (e.g., the U.S. Geological Survey, the National Oceanic and Atmospheric Administration, and the Natural Resources Censervation

- Service-Conservation Effects Assessment Project) to enhance interpretation of our findings. In addition, the LTAR network has and will continue to leverage additional funding from stakeholders and commodity groups to enhance research.
- Ultimately, a balance of local and national concerns is expected to support effective strategies for sustainable intensification that reflect the broad diversity and national ambitions of the United States.



Long-Term Agroecosystem Research Network

For more information, visit LTARnetwork.org

In accordance with Federal civil rights law and U.S. Department of Agriculture (USDA) civil rights regulations and policies, the USDA, its Agencies, offices, and employees, and institutions participating in or administering USDA programs are prohibited from discriminating based on race, color, national origin, religion, sex, gender identity (including gender expression), sexual orientation, disability, age, marital status, family/parental status, income derived from a public assistance program, political beliefs, or reprisal or retaliation for prior civil rights activity, in any program or activity conducted or funded by USDA (not all bases apply to all programs). Remedies and complaint filing deadlines vary by program or incident.

Persons with disabilities who require alternative means of communication for program information (e.g., Braille, large print, audiotape, American Sign Language, etc.) should contact the responsible Agency or USDA's TARGET Center at (202) 720-2600 (voice and TTY) or contact USDA through the Federal Relay Service at (800) 877-8339. Additionally, program information may be made available in languages other than English.

To file a program discrimination complaint, complete the USDA Program Discrimination Complaint Form, AD-3027, found online at How to File a Program Discrimination Complaint and at any USDA office or write a letter addressed to USDA and provide in the letter all of the information requested in the form. To request a copy of the complaint form, call (866) 632-9992. Submit your completed form or letter to USDA by: (1) mail: U.S. Department of Agriculture, Office of the Assistant Secretary for Civil Rights, 1400 Independence Avenue, SW, Washington, D.C. 20250-9410; (2) fax: (202) 690-7442; or (3) email: program.intake@usda.gov.

USDA is an equal opportunity provider, employer, and lender.